Photographs

All images taken by City of Burlington on January 16, 2025.



Figure 1: Front Elevation of St. Luke's Anglican Church



Figure 2: Southwest Corner and Side Elevation St. Luke's Anglican Church

Appendix C - Photographs (DGM-18-25)



Figure 3: Rear (Northwest) Elevation St. Luke's Anglican Church



Figure 4: Side (Northeast) Elevation of St. Luke's Anglican Church

Appendix C – Photographs (DGM-18-25)



Figure 5: Northeast Corner of St. Luke's Anglican Church



Figure 6: View Southeast from the Church through the Row of Mature Trees

Appendix C – Photographs (DGM-18-25)



Figure 7: View Northwest from the Church through Hager Ave.



Figure 8: A Portion of St. Luke's Anglican Church Cemetery to the Rear of the Church

Appendix C - Photographs (DGM-18-25)




Figure 9: The Interior of St. Luke's Anglican Church




Figure 10: The Interior of St. Luke's Anglican Church

Appendix C - Photographs (DGM-18-25)




Figure 11: The Interior of St. Luke's Anglican Church



Figure 11: The Interior of St. Luke's Anglican Church